
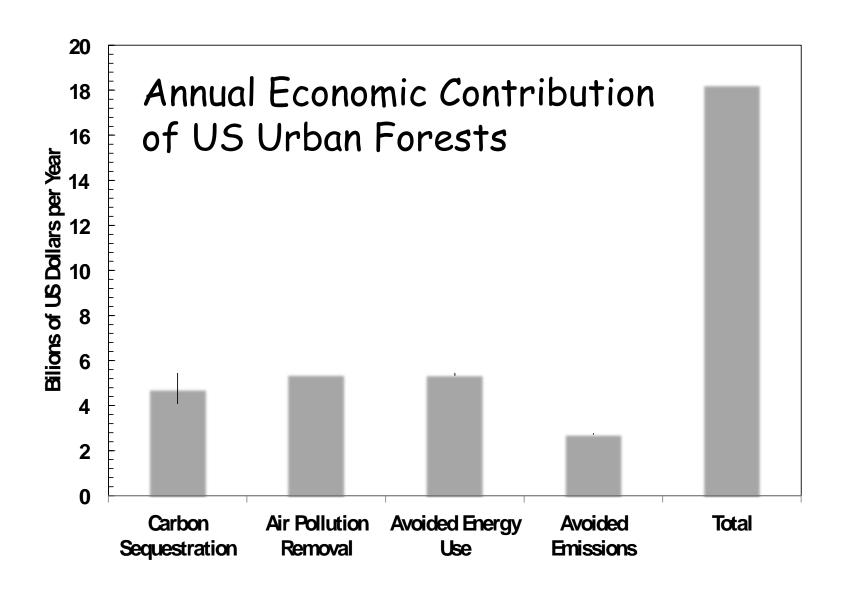
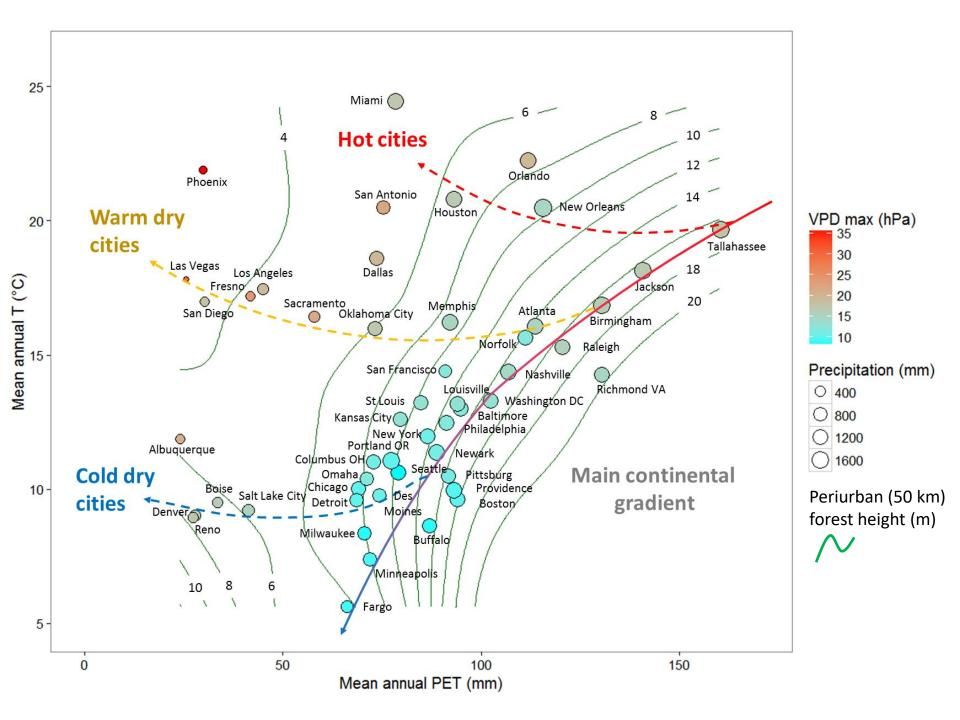
Clarifying Myths About Caribbean Cities and Using Vegetation for Making Them Adaptable and Resilient to Extreme Events

Ariel E. Lugo USDA Forest Service

Contributions from Alonso Ramírez, Omar Pérez Reyes, Olga Ramos González, Sebastián Martinuzzi, Thomas J. Brandeis, Gabriela Morales Nieves, and natural and social scientists in San Juan ULTRA

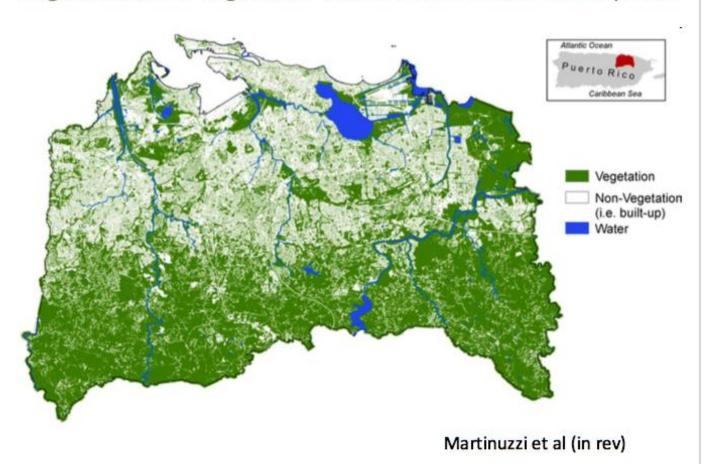






1. Low Area of Vegetation

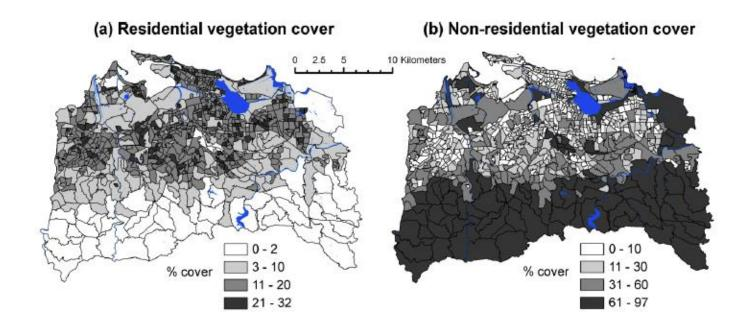
Vegetation/non-vegetation based on 0.3-meter aerial photo



Residential vegetation (yellow) vs. non-residential vegetation (green)



Martinuzzi et al (in rev)



Martinuzzi et al (in rev)

% of total Median cover by Census block group (%) Ha vegetation All vegetation 30,701 31.9 Residential 3,377 vegetation 11.0 14.1 Non-residential 27,325 89.0 15.1 vegetation

Martinuzzi et al (in rev)

- 1. Low Area of Vegetation
- 2. The Polluted River Had to be Depauperate in Species



Actual Field Work

- Uncovered 120 taxa of aquatic organisms (fish [12 species], insects, crustaceans, other invertebrates, reptiles)
- High fish biomass
- A rare sponge (Spongilla laba)
- A shrimp species thought extinct (Palaemon pandaliformis) but actually common in this river.




- 1. Low Area of Vegetation
- 2. The Polluted River Had to be Depauperate in Species
- 3. The City is Biologically and Ecologically Homogenized


Urban Forest Inventories for San Juan: Brandeis et al. 2014

- In 6.34 ha sampled at random in 2011:
 86 tree and shrub species
- In 6.68 ha sampled at random in 2001:
 75 tree and shrub species
- Shannon-Wiener Diversity index of 3.277 and 3.101, respectively (not bad!)



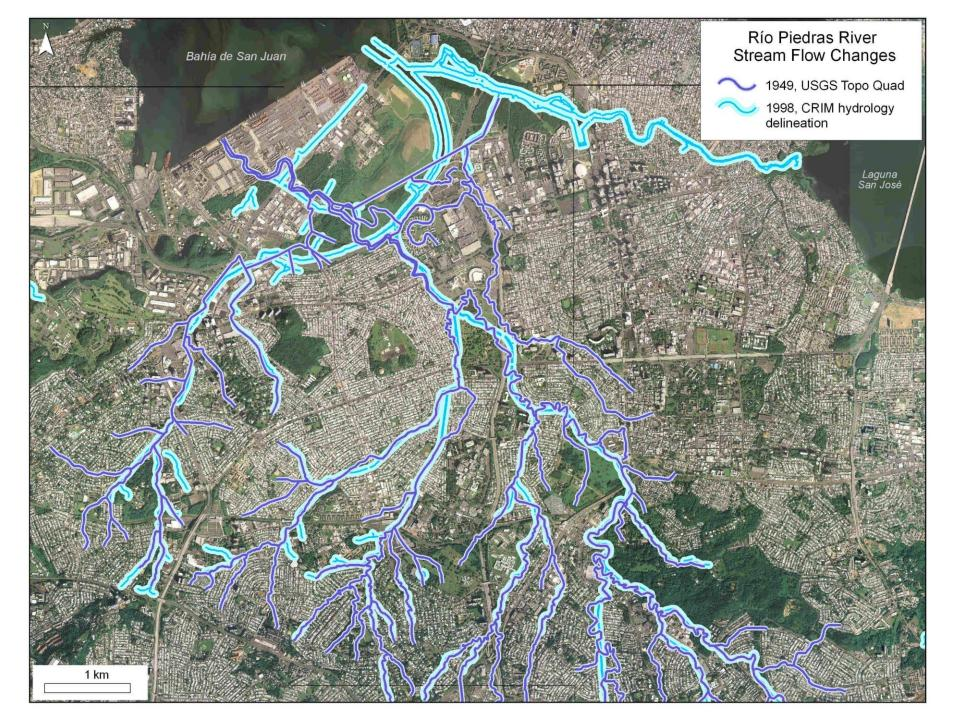


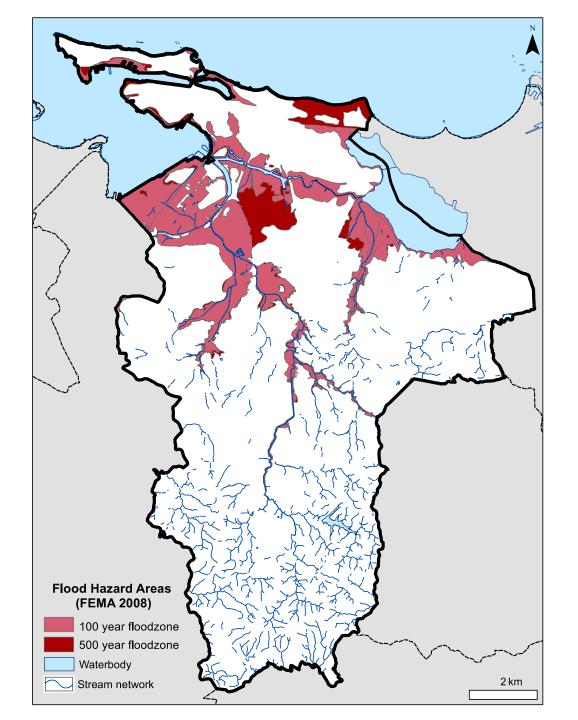




- 1. Low Area of Vegetation
- 2. The Polluted River Had to be Depauperate in Species
- 3. The City is Biologically and Ecologically Homogenized
- 4. Ecology Alone Can Solve the Flooding Problem



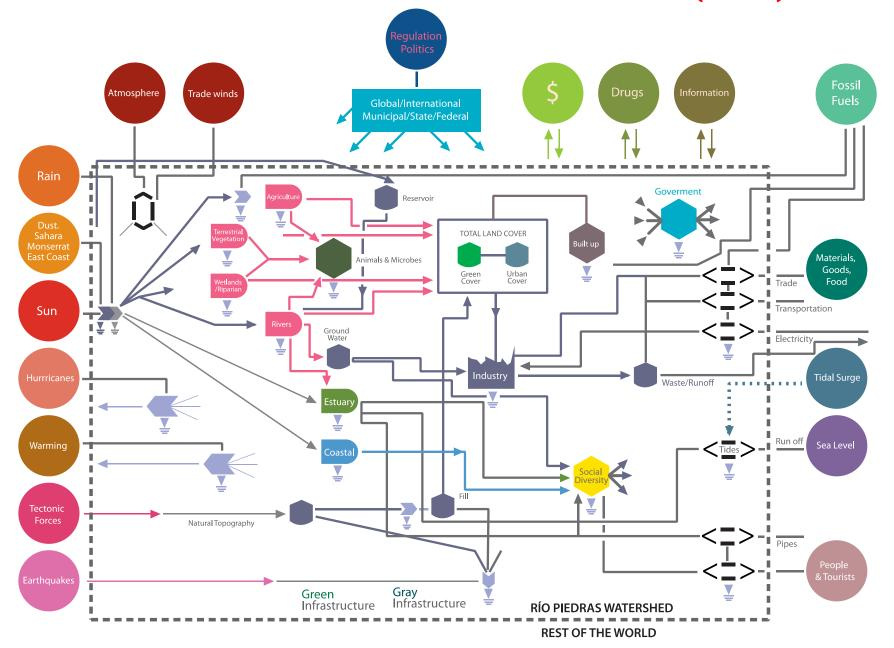




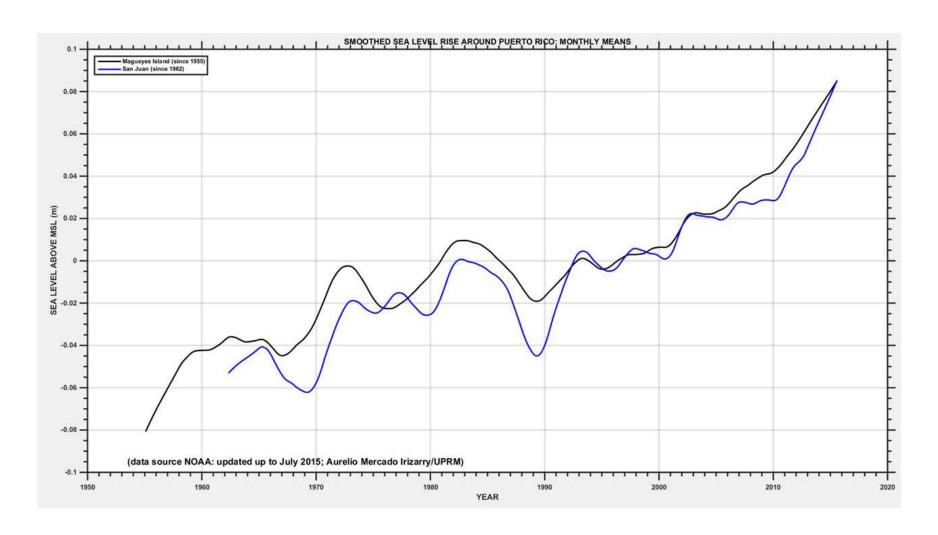


- 1. Low Area of Vegetation
- 2. The Polluted River Had to be Depauperate in Species
- 3. The City is Biologically and Ecologically Homogenized
- 4. Ecology Alone Can Solve the Flooding Problem
- 5. The City is a Simple System

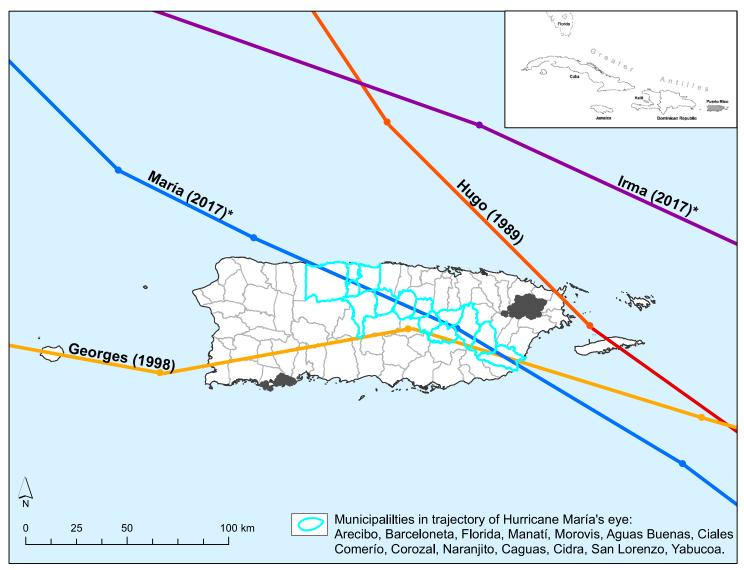
A SOCIAL-ECOLOGICAL-TECHNOLOGICAL SYSTEM (SETS)




Rising Sea Level








^{*} Preliminary trajectory (Source: NOAA National Hurricane Center)

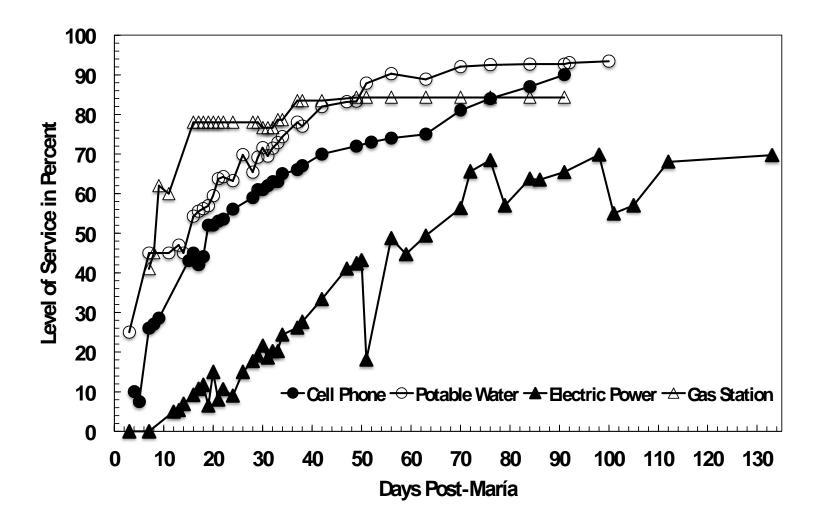








Category and Unit	Total Number	Percent Functioning
Banks (number of branches)	313	0
Containers (dispatched daily at ports)	1,400	0
Gasoline Stations (number)	1,100	40
Post Offices (number)	132	0
Pharmacies (number)	1045	0
Roads (miles)	5,073	8
Supermarkets (number tracked)	456	0
Telecommunication Antennas (number)	2,671	<10
Telecommunication Towers (number)	1,619	20



How did Urban Forests do?

- Those trees that were planted in the wrong place perished.
- Urban forests experienced similar effects as rural forests and they recovered as fast.
- The city was hotter because of the loss of forest canopy and leaves.
- People recognized the importance of vegetation for water quality and advocated reforestation.

Moving Forward: María Was An Experiment That Can Benefit Other Countries

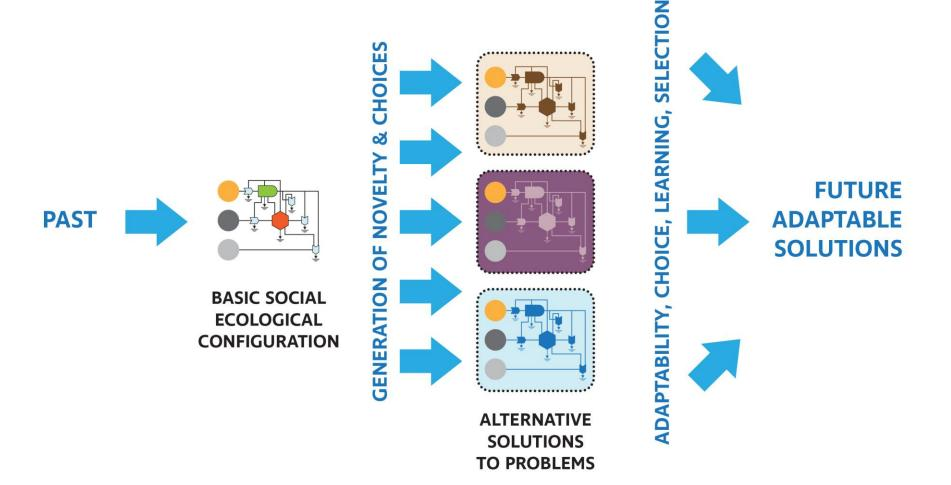
- Complex adaptive system's thinking along the lines of SETS.
- A focus on learning.
- Increased participation.
- Inclusivity, connectivity, and transparency.
- Polycentric governance.

Surprised by Deforestation

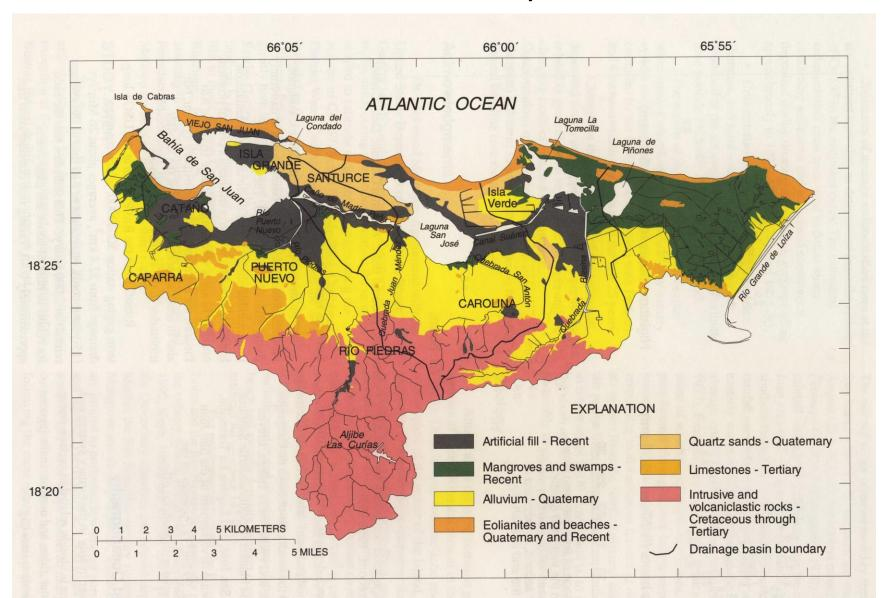
¿Questions?



ADAPTING TO ENVIRONMENTAL CHANGE

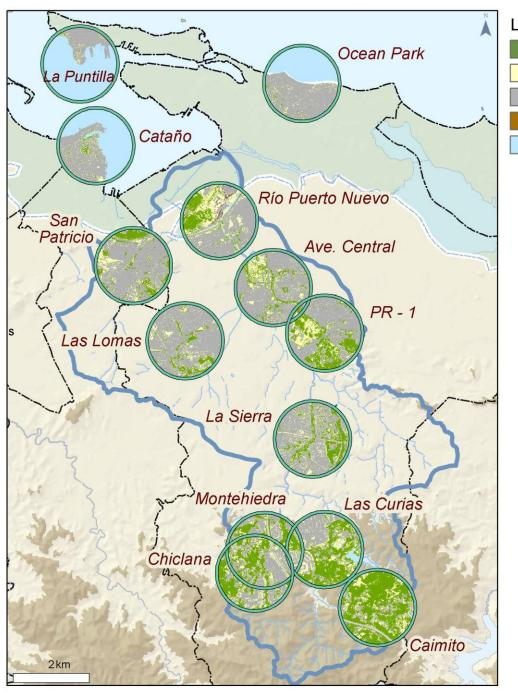


Generalized Surficial Geology (Webb and Gomez Gomez 1998)









Land Cover (IKONOS 2002, American Forests)

Tree cover

Cropland, pasture, grassy areas

Impervious surfaces

Bare areas

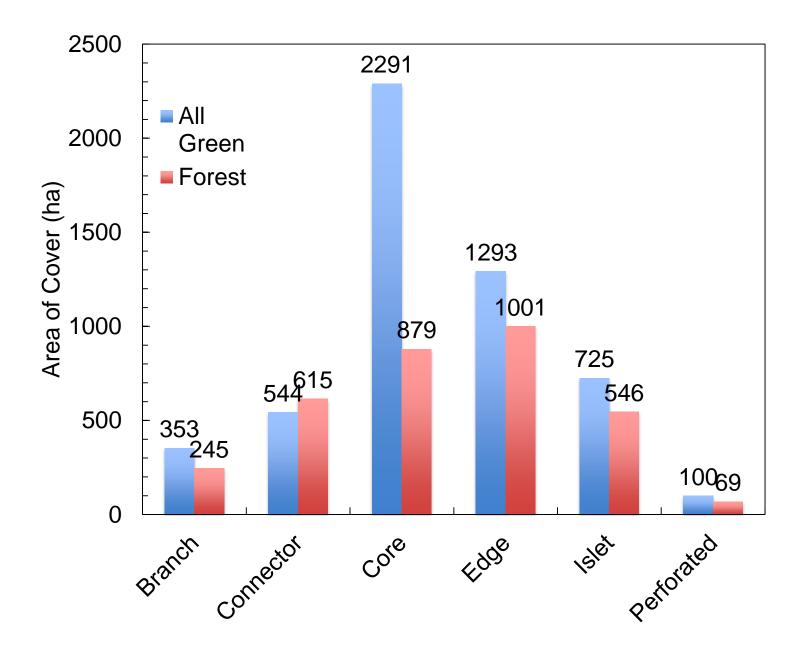
Water

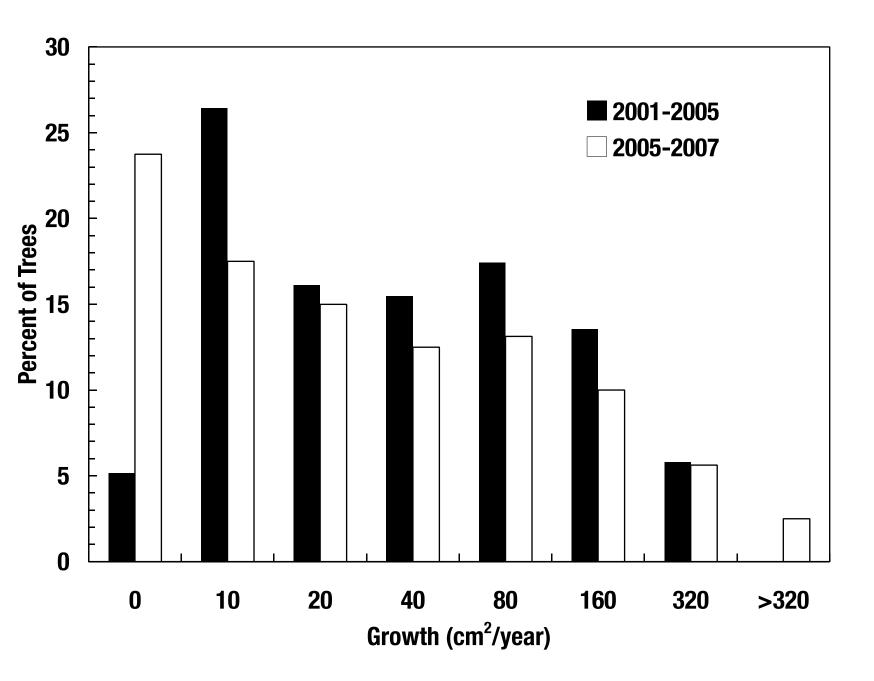
Detail of the Green Infrastructure at La Sierra ULTRA Circle



2002 - 4 meters spatial resolution

2010 - 0.3 meters spatial resolution





Social-Ecological-Technological (SETS) Effects of María

- Changed the social, ecological and technological conditions under which systems had to function.
- Set organisms, institutions & organizations in motion.
- Reduced the connectivity among all subsystems, isolating their components and retarding recovery.
- · Increased heterogeneity of conditions.
- Induced creativity and innovation (legal and illegal).
- Exposed social and technological weaknesses, particularly governance.
- Few weaknesses in forests.

The Anthropocene Challenges Cities

- By exposing them to novel changing conditions.
- This includes extreme events such as heat islands, rising sea levels, intense rainfalls, long-lasting droughts, stronger hurricanes.
- Extreme events expose the weaknesses of our social-ecological and technological systems (SETS).
- · They test our adaptability and resilience.